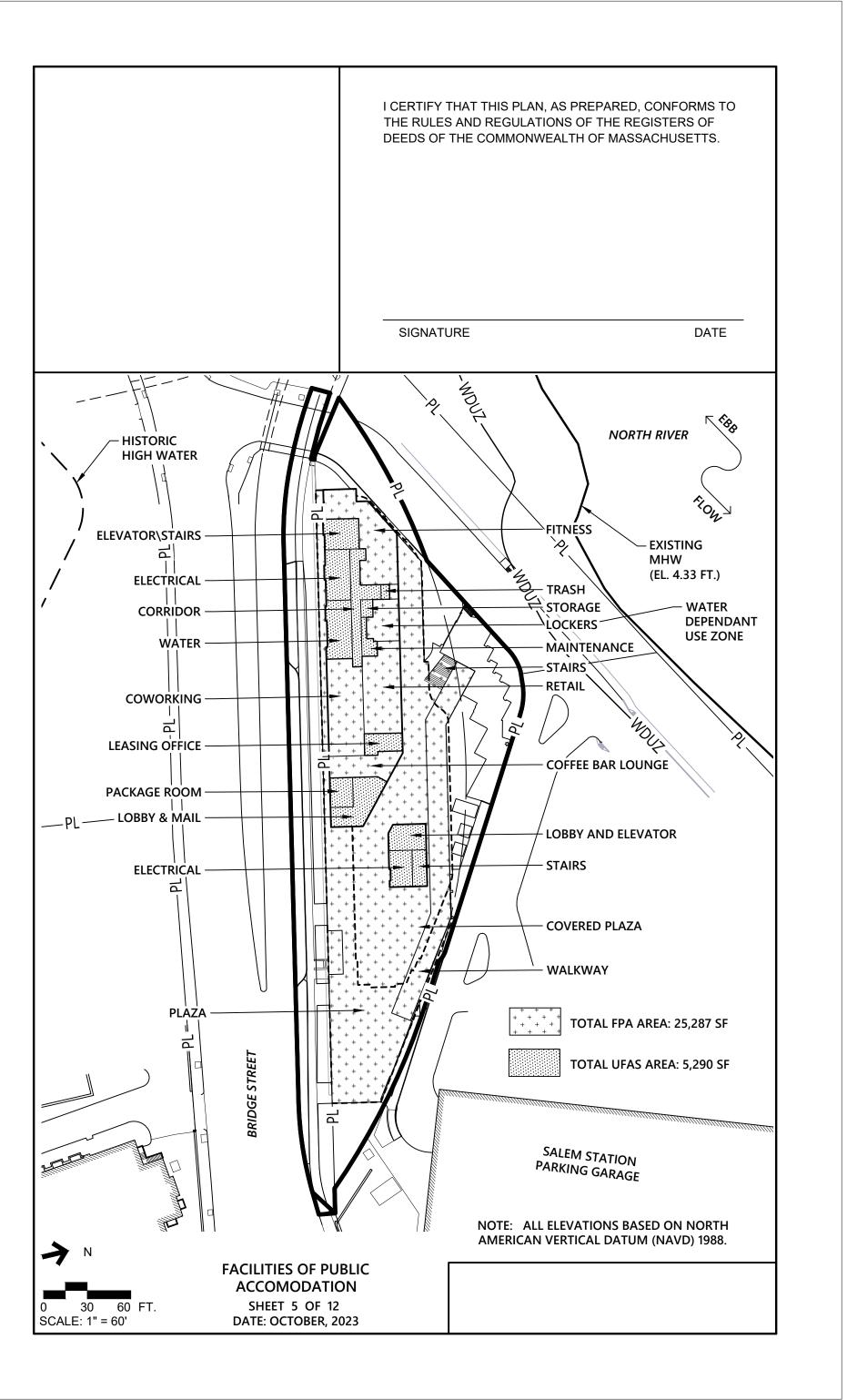
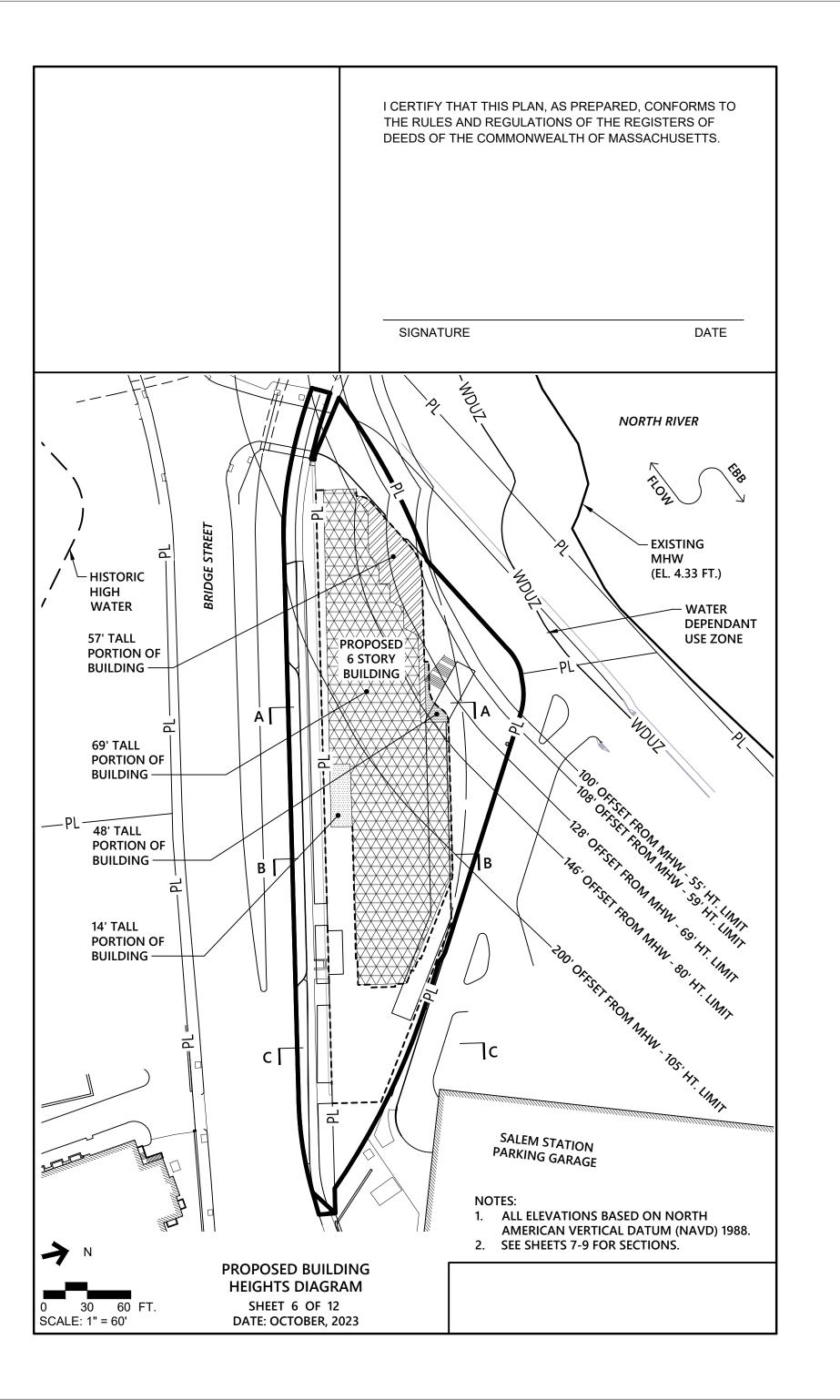
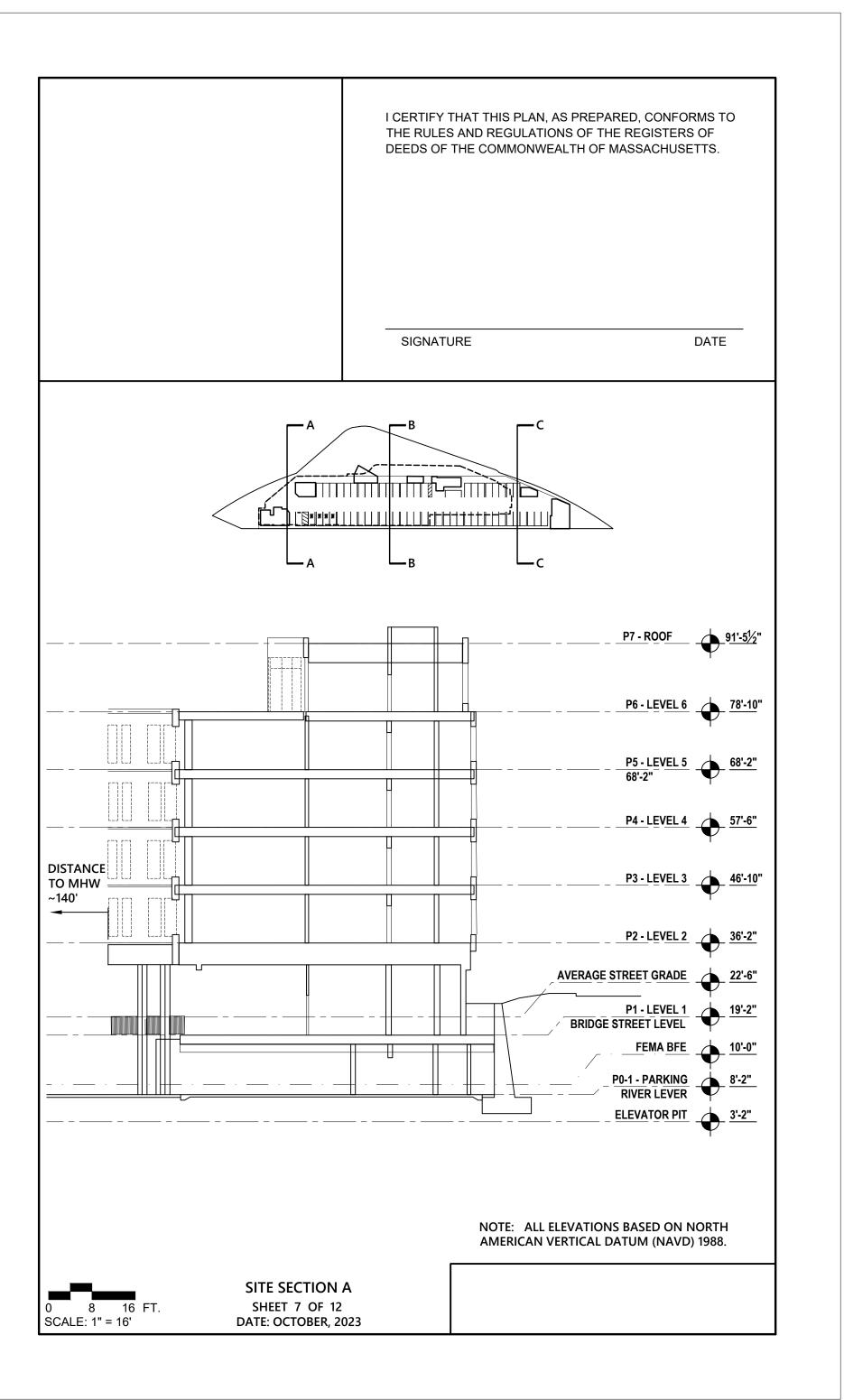
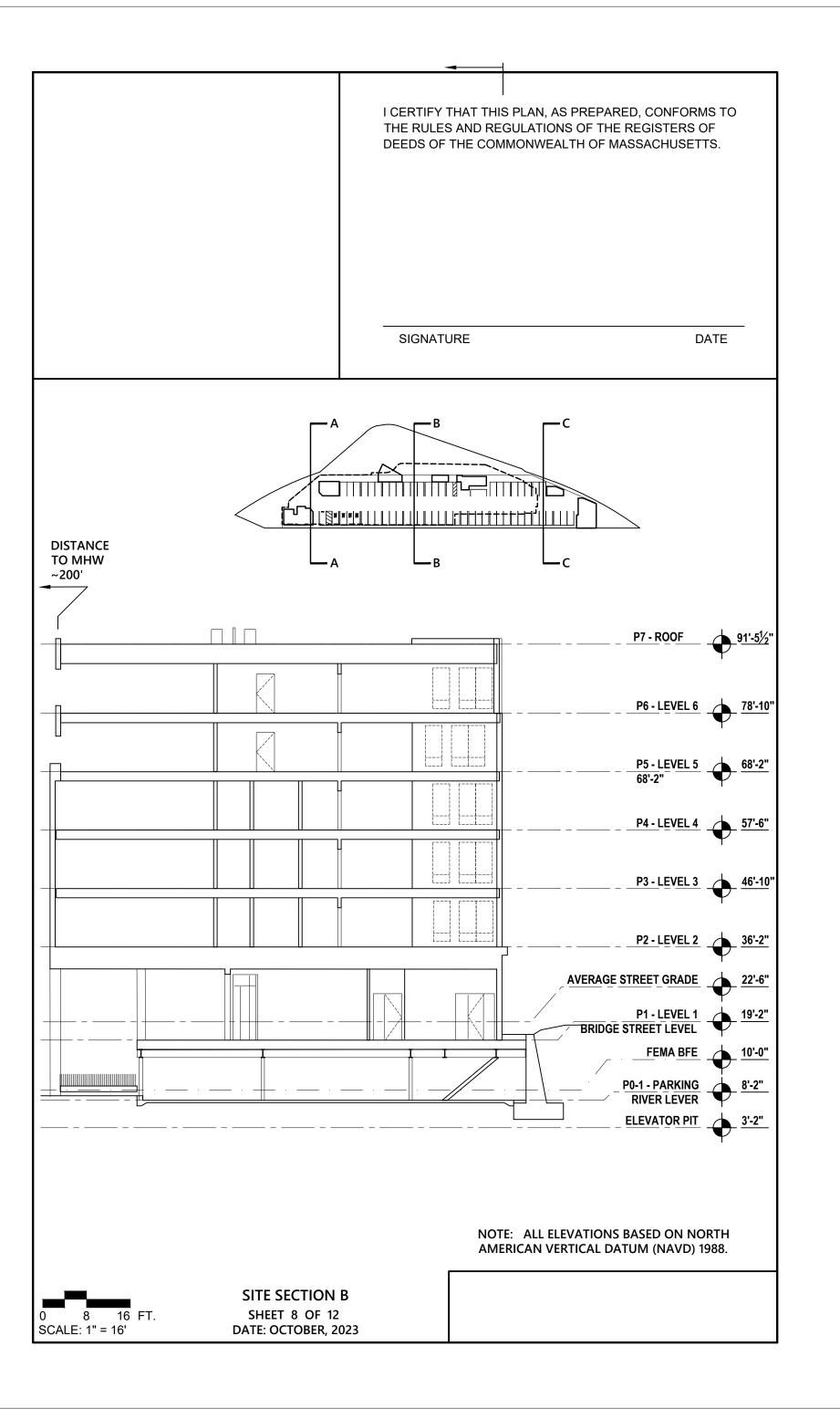


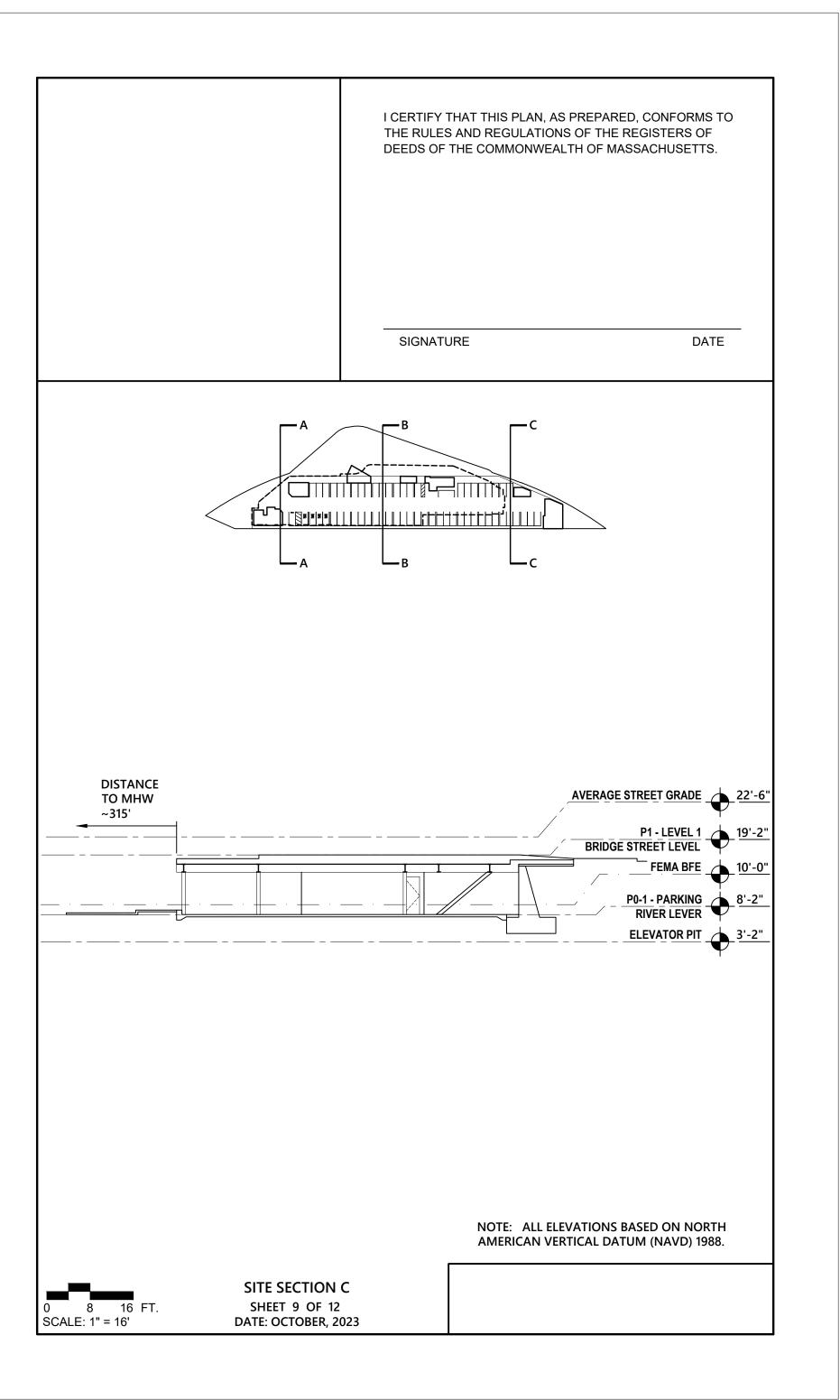
I CERTIFY THAT THIS PLAN, AS PREPARED, CONFORMS TO THE RULES AND REGULATIONS OF THE REGISTERS OF DEEDS OF THE COMMONWEALTH OF MASSACHUSETTS. **SIGNATURE** DATE NORTH RIVER **EXISTING** MHW (EL. 4.33 FT.) WATER HISTORIC DEPENDANT **HIGH WATER** BRIDGE STREET **USE ZONE** 굽 **LEGEND** 집 **RIVER LEVEL** PEDESTRIAN OPEN SPACE: 9,708 SF **RIVER LEVEL VEHICULAR OPEN SPACE: 2,062 SF BRIDGE STREET LEVEL** PEDESTRIAN OPEN SPACE: 16,224 SF **BRIDGE STREET LEVEL VEHICULAR OPEN SPACE: 2,650 SF** SALEM STATION PARKING GARAGE NOTE: ALL ELEVATIONS BASED ON NORTH AMERICAN VERTICAL DATUM (NAVD) 1988. **OPEN SPACE** SHEET 4 OF 12 60 FT. SCALE: 1" = 60' DATE: OCTOBER, 2023











I CERTIFY THAT THIS PLAN, AS PREPARED, CONFORMS TO THE RULES AND REGULATIONS OF THE REGISTERS OF DEEDS OF THE COMMONWEALTH OF MASSACHUSETTS. SIGNATURE DATE <u>LEGEND</u> **FPT AREA FOR** RESIDENTIAL **SECOND FLOOR PLAN** THIRD FLOOR PLAN USE **SECOND AND THIRD FLOOR PLANS** SHEET 10 OF 12 40 FT. SCALE: 1" = 40' DATE: OCTOBER, 2023

I CERTIFY THAT THIS PLAN, AS PREPARED, CONFORMS TO THE RULES AND REGULATIONS OF THE REGISTERS OF DEEDS OF THE COMMONWEALTH OF MASSACHUSETTS. SIGNATURE DATE / <u>LEGEND</u> **FPT AREA FOR** RESIDENTIAL FOURTH FLOOR PLAN FIFTH FLOOR PLAN USE **FOURTH AND FIFTH FLOOR PLANS** SHEET 11 OF 12 40 FT. SCALE: 1" = 40' DATE: OCTOBER, 2023

I CERTIFY THAT THIS PLAN, AS PREPARED, CONFORMS TO THE RULES AND REGULATIONS OF THE REGISTERS OF DEEDS OF THE COMMONWEALTH OF MASSACHUSETTS. SIGNATURE DATE **LEGEND FPT AREA FOR** RESIDENTIAL USE SIXTH FLOOR PLAN SHEET 12 OF 12 40 FT. SCALE: 1" = 40' DATE: OCTOBER, 2023